

TOWN OF BATTLEFORD

DECK GUIDELINES

Deck: a raised platform, with or without rails, for use by those occupying the principal building.

BUILDING PERMITS

Applicant must complete a Development Permit; Building Permit and CCA Checklist Form. All construction to be inspected by the Town's Building Inspector. Permits are to be completed and signed by the applicant. A building permit is valid for <u>6 months</u>. If the work has not started prior to this period; a new permit <u>must be obtained</u>, unless prior written approval has been granted. All contractors are required to be licensed with the Town and should be listed on the permit. Please contain loose debris on construction site.

PLOT PLANS

Submit <u>in ink</u>, a plot plan <u>drawn to scale</u> on an 8 1/2" x 11" paper (use a ruler) or PDF file indicating the direction (north) or use area provided in checklist. Show the lot size, locations of all existing and proposed buildings and all setbacks (see Figure 1). Date and sign the plot plan, include street address and legal description. Pictures or pamphlets can be submitted in addition to permit and plot plan. Submit a copy of a surveyor's certificate if available. All measurements are to be done in metric.

INSPECTIONS

Please contact the Town's Building Inspector, Ryan Shepherd, CCA at 306-441-3989. Allow 2 business days' notice before inspections are required.

PROPERTY PIN LOCATION

It is the property owner's responsibility to find the property pins.

REQUIRED DECK SETBACKS

Front Yard Deck						
Less than 0.4m in height More than 0.4m in height						
Front Yard Projection	N/A	1.8m				
Side Yard	0m	0.5m				

Rear Yard Deck					
	More than 0.6m in height				
Side Yard	0m	0.5m			
Rear Yard	3m	see rear yard projection			
Rear Yard Projection N/A 3m					
Minimum setback requirements measured from the property line (See Figure 1)					

PROPERTY SETBACKS

Minimum setback requirements measured from the property line:					
	RMH				
Front Yard	6 meters	6 meters	7.5 meters	3 meters	
Side Yard	1.2 meters	1.2 meters	3 meters	1.2 meters	
Rear Yard	7.5 meters	4.5 meters	5 meters	3 meters	
Side Yard (corner)	3 meters	3 meters	3 meters	3 meters or 4.5 meters no lane or door faces side yard	

This is to use as a quick reference only. More information may be required depending on the type of development. Please refer all your questions to Town Hall at 306-937-6200. Before any type of construction, it is your responsibility to locate all utilities.

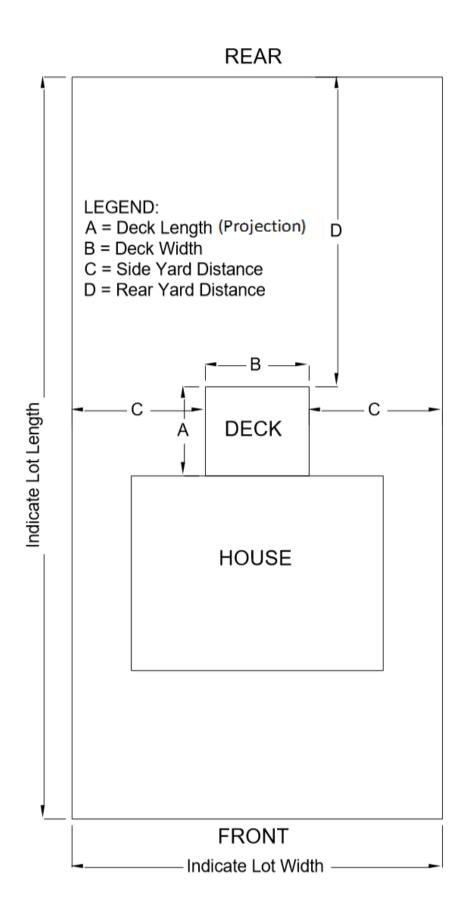


Figure 1 – Typical Site Plan



TOWN OF BATTLEFORD Application #: ___

Application #: _____

APPLICATION FOR DEVELOPMENT PERMIT

THIS IS NOT A DEVELOPMENT PERMIT -

You are advised to check the regulations in the Town of Battleford Zoning Bylaw that govern the type of development being proposed prior to completing this application. Fill out only those sections of the application which are relevant to your proposal. Attach additional sheets if necessary.


Applicant In	formation	2	Registered Ov	vner Information	(if different	from ap	plicant)
Full Name Address		-	Full Name Address				
Phone Fax Email		_	Phone Fax Email				
Property Inf	ormation (include any applicable)						
Lot	Block Registered Plan No. ½ Sec		Гwp				
Proposed De	velopment Information						
a) Existing use	of land and/or buildings:						
				EXISTING SIZE:			
b) Proposed us	se of land and/or buildings:						
				PROPOSED SIZE	:		
c) Proposed co	nstruction and alteration of buildings: _						
d) List any adja	cent or nearby land uses:						
e) Any additior	nal information which may be relevant:						
f) Proposed da	te of start: g	Prop	oosed date of co	ompletion:			

_						
5	Development Context					
	Consult the Town of Battleford Official Community Plan Bylaw, the proposed development site is located within any of the following	Map 1 – Future Land Use Concept, and indicate with whether owing areas:				
	Existing Residential	Future Industrial				
	Existing Mixed-Use	Future Community Service				
	Existing Commercial	Future Parks & Recreation				
	Existing Industrial	Future Utilities & Infrastructure				
	Existing Community Service					
	Existing Parks & Recreation	Potential Residential				
	Existing Utilities & Infrastructure	Potential Mixed-Use				
	Vacant & Agricultural Land					
	Future Residential	Potential Community Service				
	Future Mixed-Use	Potential Parks & Recreation				
	Future Commercial	Potential Utilities & Infrastructure				
6	Site Plan / Vicinity Map					
	On the last page of this application, or on an additional attack	hed page, include a Site Plan of the proposed development that				
	 a) boundaries and dimensions of the site and adjacent lots b) location and size of all existing and proposed buildings and structures c) utility lines, easements, or topographic features 	 d) treed areas, water courses or bodies, landscaping and proposed lot grade information e) location of existing and proposed access points to streets and lanes 				
7	Application Fees					
	As per the Town of Battleford Zoning Bylaw, Section 3.14 – Fee	s, the applicable fees for a development permit are as follows:				
	a) Permitted principal use: \$100.00	e) Discretionary accessory use: \$200.00				
	b) Permitted accessory use: \$100.00	f) Discretionary ancillary use: \$200.00				
	c) Permitted ancillary use: \$100.00	g) Development appeal fee: up to \$50.00				
	d) Discretionary principal use: \$200.00	(as specified by the Development Appeals Board)				
	These fees are in addition to any fees relating to a zoning amen	dment. All relevant fees must be included with this application.				
8	Declaration of Applicant					
	at the	in the Decision of				
	Saskatchewan, solemnly declare that the above statements codeclaration conscientiously believing it to be true, and knowing	of of in the Province of ontained within this application are true, and I make this solemn that it is of the same force and effect as if made under oath, and entry upon the land described herein by the person(s) authorized equired for reviewing this application.				
	Signature of Applicant					
	Signature of Applicant	butc				
	TOWN CD	ATTLEFORD				

TOWN of BATTLEFORD

—— SASKATCHEWAN ——

SITE PLAN / VICINITY MAP



Plan Review Checklist - Decks


Home Owner/Builders: The following information is required when submitting an application for a residential building permit and before a building permit is issued. The plan review will not begin until all required information is provided.

Required Information:

- 2 sets of Site Plans with the following information
 - o Show size and location of proposed deck
 - Show size and location of existing buildings on property
 - Show lot dimensions and shape
 - o Show distance between buildings and property lines
 - o Show North direction arrow
- 2 sets of <u>Deck Layout Drawings</u> with the following information
 - o Interior wall location (if enclosed)
 - Window sizes and locations (if enclosed)
 - o Door sizes, location and swing direction
- 2 copies of the <u>Deck Checklist</u> properly filled out
 - Piles or an engineer's design may be required for a deck greater than 2' and 55m² or if the deck is supporting a roof load.
- 2 copies of the <u>Building Permit Application</u> properly filled out

Required On-Site Inspections: (inspection requirements may change depending on the project type and size)

- Plan Review (Prior to the commencement of any construction)
- Framing/Final (Prior to using deck)





TOWN OF BATTLEFORD APPLICATION FOR BUILDING PERMIT

FORM A PERMIT #_____

The undersigned	owner or agent no	ereby applies for a permi	t to:	
construct;	alter;	_ re-construct; mo	ove-in pre-built;	_ move-in existing,
a building accord	ding to the informa	tion below and to the pla	ns and documents a	ttached to this application.
Type of Building:	One-Ur	nit Dwelling	Two-U	nit Dwelling
Intended Use:				
Civic address of	construction:			
Owner:			Teleph	none:
Mailing Address:				
				none:
				one:
Zoning District:				
		CONS	STRUCTION DETAIL	_S
Building Size:		_ Length:	Width:	Wall Height:
No. of Storeys: _		_ Fire Escapes:		_ No. of Stairways:
		No. of Exits: _		Width of Exits:
If moved in, year	built:		(include exterio	or and interior pictures)
Route:				
Mover:			Date of Propose	ed Move:
ITEM:	MATERIAL:	SIZE	: SPACING:	OTHER DETAILS:
Footings: Mobile Homes:				
* Blocking:				
Foundation:				
Ext. Walls: Int. Walls:				
Roof:				
Studding:				
Floor Joists:	_			
Beams: Rafters (Truss):				
Chimney:	-			
Other:				
Heating:	Туре:		Size:	
Plumbing:	No. Baths:	Sinks:	W.C.'s:	Urinals:
Lighting:		Foundation	Soil Classification a	nd Type:

CONTRACTORS

	NAME:	MAILING	G ADDRESS:	TELEPHONE:	
Structural:					<u></u>
Plumbing:					<u></u>
Electrical:					
Painting & Decorating:					_
Excavation & Trucking:					<u> </u>
Roofing:					_
Masonry:					_
Estimated Cost of	of Building: (excluding	site): \$			
Floor area of buil	ding: (excluding unfini	shed basement)		sq. ft. (m)	
Building Permit F	ee \$		Receipt No.		
compliance with	the building bylaw of th	ne municipality and with	any other applicable	acknowledge that it is my respond bylaws, acts and regulations registrorized representatives.	
	npleted by Building I				
,		. ,	to		
a building to be u			on civic address or I		_
_		ock			_
		d			
This permit expi of 6 months, unle	res 6 months from the ess by prior written agreens, any deviation, omi	ne date of issue if work eement from the munici	is not commenced wi	ithin that period or if work is sus d representative. This permit is requires approval from the mun	issued under the
Estimated value of	construction \$		Permit fee \$ j		-
Date zoning.building.per	mit.application.June/2013	 3	Signature of Authorized	d Representative	